Area





Located on at the peak of Mt. Atago (26m above sea level), this shrine is believed by many to ward off fires. The steeper hill has an 86-step stone stairway on a 40 degree incline that folk legend says Magaki Heikuro rode up and down on his horse in 1630.

This is one of the family

temples of the Tokugawa

Clan (Kaneiii Temple in Ueno

is another). Six shoguns are

buried here. The temple

ontains many treasures

ncluding Important Cultural





Kyu-Shiba-rikyu Gardens



This famed garden retains the dens of early Edo period feudal lords. A circuit-style garden with a pond, it has been named a Place of Scenic Beauty by the ny sights include the beautifully arranged stones, the cherry trees, the changing au tumn leaves, and more



The Toranomon Hills Mori Tower skyscraper complex Shimbashi SL Sguare is frequently used for personstretches 247m into the sky and contains offices, a on-the-street television interviews. Shimbashi Statior hotel, and residential and commercial spaces. In was the starting point for railway construction in Jafront of the entrance lies Oval Square, a 6,000 pan. A street famous for food and drink can be found under the train tracks near the square, which is square meter outdoor space crowded with people stopping in after work every day





2 Shimbashi SL Square

The 333 meter-tall symbol of Tokyo. The main deck stands 150 meters above the ground, and its wooden floor has a glass area called the "Skywalk Window". Don't miss the stunning night views from the 250-meter-high top deck.

6 Shiba Park



beautifully by plum blos soms in early spring and cherry blossoms in spring.

This park is one of the oldest parks in Japan and is also the site of the Maruyama Kofun burial nound. The park is colored

8 WATERS takeshiba



2

O

O

O

O

Area

13 Azabudai Hills

Map D-4 1 03-6433-810

15 Azabu Hikawa Shrine

Kakurinji Temple (Seishoko)

Dedicated to Lord Kato Kivomasa, this temple has been well-known

since the Edo period as "Seisho-ko-sama" (this name uses another

ronunciation for the characters of "Kiyomasa"). Each year on May

4-5 a "kachi mamori" charm containing iris leaves is awarded

during the Seisho-ko Festival. These charms signify overcoming the

Connecting Meguro-dori and Gaien Nishi-dori ave-

trees and home to stylish restaurants, cafes, and

boutiques. Adults can enjoy soaking in its elegant

troubles of life by drawing on Seisho-ko's luck in battle.

Platinum-dori Street



An art museum with a beautiful, wave-like curved glass exterior designed by the late Kisho Kurokawa The Art Center serves a new style of function and has no permanent collection

Roppongi Hills TOKYO CITY VIEW Map C-4 1 03-640

This observation deck is an open space located 250 meters above sea level on the 52nd floor of Roppongi Hills Mori Tower In addition to offering magnificent panoramic views of the dynamic landscape and the sparkling city at night, the deck hosts exhibitions and events in harmony with the breathtaking views.

Completed in November

2023, this compact city pro-

vides a variety of urban

unctions, including offices,

housing, hotels, commercial

facilities, and cultural facili-

Susanoo no Mikoto and Ya-

nato Takeru no Mikoto are

the patron gods of this

shrine which has a section

dedicated to Rishamonten

and is one stop on the Seven

Edo Hikawa Shrines pilgrim

"Modern Urban Village"

14 Zenpukuji Temple



This temple was founded in the Heian Period on a hill by Kukai Shinran also staved ere in the Kamakura Period. The temple premises are ome to many cultural assets cluding a 700-year-old nkgo known as "the upde -down tree" that is a onal Natural Monument.

16 Arisugawa-no-miya Memorial Park Map B-5 111 03-3441-9642

Mohri Garden

Map C-4 111 03-6406-6000

This promenade style Japanese garden in the Roppongi

late Edo period in the Roppongi Hills premises. Spreading

over 4,300 square meters, enjoy the refreshing ponds

enhanced by many cherry and ginkgo trees.

his shopping street features many

back one hundred years or more. The Noryosai display festi-

val is held here every August.Additionally, in the multi-pur-

the girl who was the model for the nursery rhyme "Akai Kut-

pose plaza "Patio Juban" there is a statue of "Kimi-chan,"

time-tested traditional shops dating

and streams, as well as seasonal views in spring and fall

AZABUJUBAN SHOTENGAI (Shopping street)

emises is a recreation of a famous garden from the



With an area of approximately he suburban residence of e Nanbu Morioka clan. It bsequently became the roperty of Arisugawanomiya, vho gifted it in 1934. This uiet park retains the look and atmosphere of the 17 State Guest House Akasaka Palace

S

Ŝ

9

3

an

 $\boldsymbol{\omega}$

Area

21 Nogi-jinja Shrine

Aoyama Cemetery

34 Hinode Pier

This is the arrival and departure point for water bus-

es going to Odaiba Marine Park and other destina-

tions. The pier is a base for Tokyo sightseeing from

the water and a little known spot that offers great

This Tokyo Bay landmark opened in 1993. Pedestrians

can also cross this 798m bridge by walking along the

1.7km Rainbow Promenade. It has become a popular

sightseeing spot for night scenery.

views of Rainbow Bridge at night.

Rainbow Bridge

Map F-8



Built during the Meiji period as the Crown Prince's palace, this magnificent European-style palace—a National Treasure—features neo-baroque elements Since 1974, it has been utilized as a guest house for foreign dignitaries. It is currently open for public viewing during periods when there are no guests.



Since its planting in 1923, this has become one of Japan's most famous tree-lined streets. The view of the trees' golden color in autumn is spectacular, accented by the way the trees are planted in order of height from Aoyama-dori Ave.

TOKYO MIDTOWN



This is the largest cemetery

t contains the graves of

nany notable personages

tory, such as Mokichi Saito

shimichi Okubo. This

from modern Japanese his

spot is known for its gor

jeous cherry blossoms

hich people come to view

om near and far.

Toyokawa Inari Betsuin

Man D-2 1779 03-3408-3414

This is a branch temple of Toyokawa Inari Myogonji Temple

in Aichi Prefecture. It was founded by Ooka Tadasuke, Lord

of Echizen, to enshrine the Dakini Shinten statue found on

the premises. Although this is a temple of the Soto Sect,

the Seven Lucky Gods are also enshrined here and many

Centered around

the Akasaka Biz

Tower, this large

entertainment complex is also

home to the TBS Broadcasting

Center and the

Theater, and offers events, plays food, and more.

TBS Akasaka ACT

complex with approxi-

nately 130 restaurants and

shops, including fashion and

the spacious greenery and cultural facilities suited to a

own known for design and

art, such as the Suntory

Museum of Art, which

ooasts some 3,000 works.

terior furnishings. Explore

pilgrims visit the temple from the world of entertainment.

20 akasaka Sacas

Nezu Museum



This location preserves and anese and Eastern antiquiies gathered by Kaichiro Nezu the First, a prominent businessman. View works rom a variety of genres, which vary by exhibition, inluding paintings, ceramics and more. The huge garden

The rees and lowers of Minato City

Flowering dogwood Flowering dogwood is a deciduous broad-leaved tree of the City tree: Flowering dogwood family Cornaceae, native to North America.]

The flowering dogwood came to Japan in 1915 as a gift from the City of Washington to the City of Tokyo in return for their gift of cherry trees, and served as a bridge for international exchange. Mature trees reach 5 to 7 meters in height. White and pink flowers bloom in spring, and the tree's red berries and red leaves are beautiful in the fall, attracting small birds.

City flower: Hydrangea IA deciduous broad-leaved tree of the family Saxifragaceae, native to Japan (southern Kanto region).]

Types of hydrangea include the gaku hydrangea and the tama hydrangea. nis plant has been growing wild in the Kanto region since ancient times. The color of the flowers changes depending on rainfall and other factors. It is a flower with a

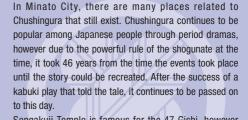
rich international flavor, and its scientific name is "Otakusa," after Dr. Siebold's gift to Otaki Kusumoto.

City flower: Rose A member of the family Rosaceae, native to Japan, China, and urope. Evergreen or deciduous shrubs or vines]

The rose is a colorful and fragrant flower with an abundance of 💎 🏲 varieties. The multiflora rose (noibara) has been growing wild in Japan for a long time Many roses cultivated today came from abroad, and there is a record of the establishment of a rose garden in Shiba Park in 1887, making it a flower with a rich international flavor

Chushingura

remembering history as time passes on



Sengakuji Temple is famous for the 47 Gishi, however people still visit the Takanawa Sengakuji Temple today. Akagaki Genzo was famous as a heavy drinker. When one looks closely at his tombstone, chips in it can be seen, and people still throw drinking alcohol on it. Even today, the people treat him as a friend to the 47 Gishi.

Places related to Chushingura

A Sengakuji Temple ... B The Site where Seppuku (hara-kiri) was performed

C Historic Site of The Residence of Sengoku

■ The Remains of Mizuno Kenmotsu's Residence. · · · MAP E-6 E The Remains of Extreme Loyalty of Oishi Yoshitaka

F Nambu-zaka MAP D-3

Hisakuni-jinja Shrine (Hotei)

MAP D-3 2-1-16 Roppongi, Minato-ku

TEL 03-5544-8020

Hotei the god of fortune and wealth is en-

Minato City Promotional Logo

In May 2016, Minato City formulated the "Minato City Promotion Strategy," and has been carrying out city promotions to communicate Minato City's attractions, brand, and image to people in Japan and overseas. As one of our activities, we have created a "City Promotional Logo" that expresses the urban image of Minato City and conveys its attractiveness.

The logo is used in all situations to foster a sense of unity and further collaboration with diverse actors, including residents of Minato City, as well as to facilitate the promotion of Minato City through the concerted efforts of all the city office staff.

Minato City's promotion strategy contains the following six images of the city and colors for each of these images. Imayo-iro (light vermillion red) A city that is open

to the world and embraces diversity Kakitsubata (iris blue) A city with colorful art and culture and a rich history

Tobi-iro (dark red-brown) A safe and secure city Tokiwa-iro (forest green) An attractive city with a beautiful cityscape

Ruri-iro (azure) A convenient city with excellent accessibility Aka-daidai (red-orange) A city of warmth, kindness,







Area

<u>a</u>



TOKYO METROPOLITAN TEIEN ART MUSEUM

Takanawa Fire Station Nihonenoki Branch

Shirokanehikawa-jinja Shrine

This shrine has three patron kami (gods): Susanoo no Mikoto, Yamato Takeru no Mikoto and Kushinada Hime no Mikoto. The premises hold both a Kemmu shrine and an Inari shrine.

Minato City

27 Local History Museum

This multipurpose complex, with the Local History Museum at its heart, is housed in the preserved and restored former Institute of Public Health, which was built in 1938. The facade was created in the Gothic style, and is covered in scratch tile (which have vertical grooves). This style is known as "Uchida Gothic," named after its designer, Yoshikazu Uchida.

he former residence of

Prince Asaka, built in 1933,

was renovated into a muse-

um in 1983, at which time it

was opened to the public

This is a rare example of a

historic building combining

art deco-style architecture

together with magnificent

gardens (designated as an

nportant Cultural Property).

Completed in 1933, this

building became a local

symbol thanks to its retro

appearance based on the

German Expressionist archi-

tecture that was popular

post-WWI. It was chosen as

a Tokyo Metropolitan Gov-ernment Selected Historical

Structure in 2010.

SENGAKUJI Temple Map C-7 III 03-3441-5560



This temple is the family temple of the Asano Clan, rulers of Ako Domain during the Edo period. Graves on the site include those of Asano Naganori Asano Naganori (titled Takumi no Kami) set off the events leading to the Chushingura, the incident involv ing the Ako Gishi (known abroad as the 47 ronin), and their graves are also in the temple grounds.



This complex houses an aquarium, various attracions and even a stadium The highly entertaining aquarium offers different dolphin performances in the day and evening, as well as highly intricate theme-based tank exhibitions.



<u>a</u>

9

Area

Statue of Liberty

Map G-9

37 SHINAGAWA SEASON TERRACE



This small boat terminal opened at Hinode Pier in August 2019. The waiting area has cafes and restaurants offering an extensive view of Tokyo Bay so you can enjoy a break and a meal while sayoring the sea and the natural world



Hall. It is a Minato City Tangible Cultural Asset and is among the oldest surviving examples of wooden "kemban" structures in Tokyo. Local residents pushed for the building to be conserved and reused, leading to maintenance work. The Center opened in April 2020.

This building has restaurants,

clinics, a running station, and

more. To the north side lies 3.5

ha of green land, where fami-

lies living nearby come to relax.

/arious events are held here

throughout the seasons. It is

used as a location for television

dramas, and is also a popular

spot for night scenery due to

This 11 meter-tall, 9 ton

bronze statue has been rec-

unized as "a replica of the

Statue of Liberty" from

France. It was produced by

the Tokyo Waterfront City

to the Tokyo Metropolis.

ssociation and presented

the great view of Tokyo Tower

Odaiba Marine Park Map H-9 111 03-5531-0852 General park information



Odajha Marine Park is a place to enjoy playing on the sandy beach or wind surfing in Tokvo Bav. Rainbow Bridge stands in front of it, and the Tokyo cityscane onposite makes for fantastic nighttime viewing.





servation room is located about 100m above the ground, and offers a 270-degree panoramic seaside view, which includes Rain bow Bridge and Tokyo Tower On clear days, you can see Mt. Fuji, the Chichibu moun tain range, and even the anzawa Mountains.



is enshrined here.





Enshrined here is Fukurokuju, who is said to bestow the three virtues of happiness (Fuku), retainer's stipend (Roku), and Ion-

Tenso-jinja Shrine (Fukurokuju)

Map C-3 7-7-7 Roppongi, Minato-ku

03-3408-5898



of Fortune

Visit them all and you will find good luck

nshrines Daikokuten, who is said to bring fortune and grace to assets.

Azabu Hikawa Shrine (Bishamonten)

Daihoji Temple (Daikokuten)

MAP C-4 1-1-10 Moto-azabu, Minato-ku

TEL 03-3451-6039



Bishamonten, who takes away illnesses and disasters while realizing great ambitions, is enshrined here.





The shrine for the lucky treasure ship that carried the seven gods of fortune.

Juban Inari-jinja Shrine (Takarabune)



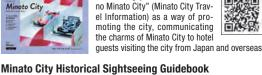
grant fortune in social success and material wealth, is enshrined here.



Enshrined here is Ebisu, who brings busi-

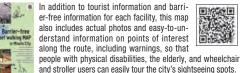


"The Best of Minato City - Read, Discover, and Enjoy" Minato City publishes "Totte Oki



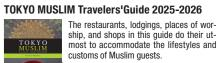
This book introduces historical tourist spots in Minato City to help domestic and international visitors explore. The focus is on ancient history, garden history, diplonatic history, and modern history.

Barrier-free street walking MAP in Minato City



Minato City Guide and Etiquette Book This book on tourism in Minato City and









nato City, we have produced and distributed a "Minato City World Promotion Video" that summarizes the diverse attractions of Minato City, including its people, city, history, culture, and nature. Time traveling

In order to attract more tourists from Japan and overseas to Mi-

Tokyo Minato City ~ Minato City World

Promotion Video(Vertical)

~ Samurai in









that cannot be experienced without visiting Minato City. Please enjoy Minato City, filled with attractions, together with beautiful images shot with a 6K camera based on the themes of Minato City's water, history, and light.



3 min. 40 sec.

3 min. 37 sec















