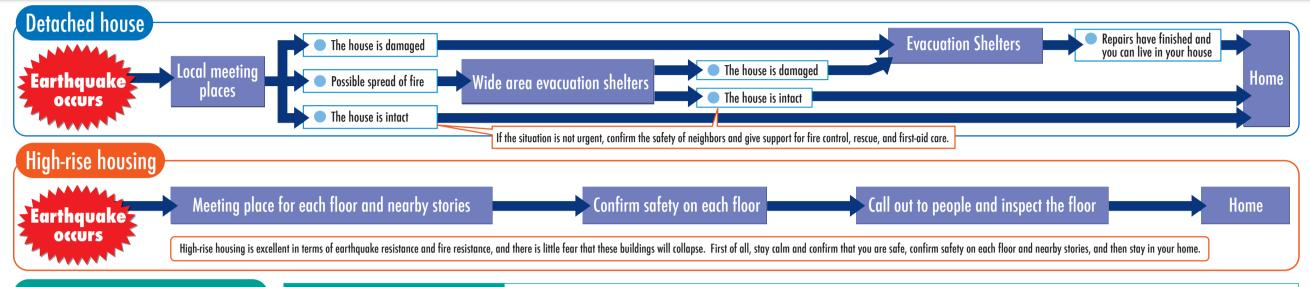


Regarding Designated Emergency Evacuation Sites

	Name of facility/site	Type of applicable extraordinary phenomena						Type of applicable extraordinary phenomena						Type of applicable extraordinary phenomena			
NO		Flood	Slope failure, debris flow or landslide	High tide	Earthquake	NO	Name of facility/site	Flood	Slope failure, debris flow or landslide	High tide	Earthquake		Name of facility/site	Flood	Slope failure, debris flow or landslide	High tide	Earthquake
1	Onarimon Elementary School	0	0	0	0	21	Minami-azabu Iki-iki Plaza		0	0	0	41	Mita Junior High School	0	0	0	0
2	Shiba Elementary School	0	0	0	0	22	Azabu Kids-to-Teens Hall / Arisu Iki-iki Plaza	0	0	0	0	42	Takamatsu Junior High School			0	0
3	Fudanotsuji Square(Minato City Industry Promotion Center)	0	0	0	0	23	Nishi-azabu Iki-iki Plaza		0	0	0	43	Takanawadai Elementary School	0	0	0	
4	Akabane Elementary School	0	0	0	0	24	ligura Iki-iki Plaza	0	0	0	0	44	Takanawa Kids-to-Teens Hall	0	0	0	0
5	Onarimon Junior High School	0	0		0	25	Akasaka Elementary School		0	0	0	45	Toyooka Iki-iki Plaza		0	0	0
6	Lifelong Learning Center		0		0	26	Aoyama Elementary School		0	0	0	46	Takanawa Iki-iki Plaza		0	0	0
7	Eco Plaza		0		0	27	Seinan Elementary School	0	0	0	0	47	Shirokane Iki-iki Plaza		0	0	
8	Welfare Plaza Sakuragawa		0		0	28	Akasaka Junior High School	0	0	0	0	48	Shirokanedai Iki-iki Plaza	0	0	0	0
9	Shimmei Kids-to-Teens Hall / Shimmei Iki-iki Plaza		0	0	0		Aoyama Junior High School	0	0	0	0	49	Shibahama Elementary School		0		0
10	Toranomon Iki-iki Plaza	0	0	0	0		Akasaka Civic Center	0	0	0	0	50	Shibaura Elementary School	0	0	0	0
11	Mita Iki-iki Plaza	0	0	0	0		Sun-Sun Akasaka(Akasaka Kids-to-Teens Hall)		0	0	0	51	Konan Elementary School	0	0		0
12	Azabu Elementary School	0	0	0	0		Akasaka Iki-iki Plaza		0	0	0	52	Konan Junior High School	0	0		0
13	Former likura Elementary School	0	0	0	0		Aoyama Iki-iki Plaza	0	0	0	0	53	Shibaura-konan Civic Center	0	0	0	0
14	Hommura Elementary School	0	0	0	0		Seinan Iki-iki Plaza	0	0	0	0	54	Minato Park Shibaura(Minato City Sports Center / Gender Equality Center)		0		0
15	Higashimachi Elementary School		0		0		Mita Elementary School	0	0	0	0		Konan Kids-to-Teens Hall		0	0	0
16	Kogai Elementary School	0	0	0	0	36	Takanawa Civic Center		0	0	0		Konan Iki-iki Plaza		0		0
17	Roppongi Junior High School	0	0	0	0		Shirokane Elementary School		0	0	0		Odaiba Gakuen, Koyo Elementary and Junior High Schools	0	0	0	0
18	Koryo Junior High School	0	0	0	0		Former Sanko Elementary School	0	0	0	0	58	Daiba Civic Center	0	0	0	0
19	Nanzan Elementary School	0	0	0	0		Shirokane no oka Gakuen Shirokane no oka Elementary and Junior High School	0	0	0	0						
20	Azabu Civic Center					40	Former Shinno Elementary School										

20 | Azabu Civic Cente "Designated emergency evacuation sites" are facilities or sites free from disaster risk that have been designated for each type of extraordinary phenomena, including floods and tsunamis, as safe evacuation sites for residents, etc. (residents, stayers and other individuals who were moved for evacuation purposes included) in cases where the risk of a disaster is imminent in What are "designated emergency evacuation sites?

Evacuation Flow



What roles do the different evacuation shelters (evacuation areas) have?

We recommend 'evacuating at home' where you will continue to live at home during a disaster unless this is impractical due to a fire or structural damage to your dwelling following a major earthquake. Please use discretion and demonstrate a spirit of cooperation with others at shelters (evacuation site)

Local Meeting Place

This is a place where neighbors temporarily gather to confirm one another's safety and receive first aid before going to an Wide area evacuation shelter. An area is established for each neighborhood association. Residents of high-rise building should gather on their own floor or a nearby floor for safety confirmation.

Wide area evacuation shelter

This is a place for temporary evacuation as a precaution against the danger of spreading fire after an earthquake. Residents will return home once the danger has passed if their homes are undamaged. Residents who can no longer live at home due to damage will go to a residents' evacation site.

Evacuation Shelters

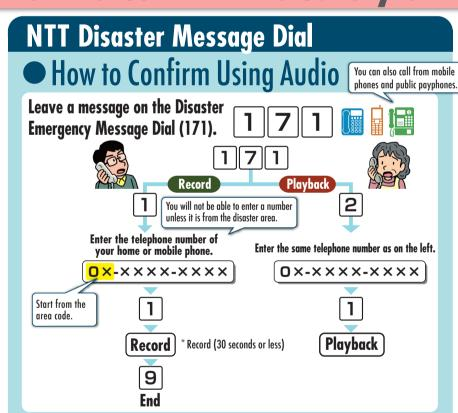
This is a temporary living space for people whose homes have been damaged in a disaster-related collapse or fire. Residents return to their homes once repairs are completed and they can resume their lives there. Evacuation centers also serve as centers for providing supplies to not only evacuees but also people continuing to live at home and for disseminating information

Welfare-related evacuation shelter A temporary place to live for elderly and people with special needs who require nursing or other services and who therefore find it difficult to live in a Evacuation Shelter.

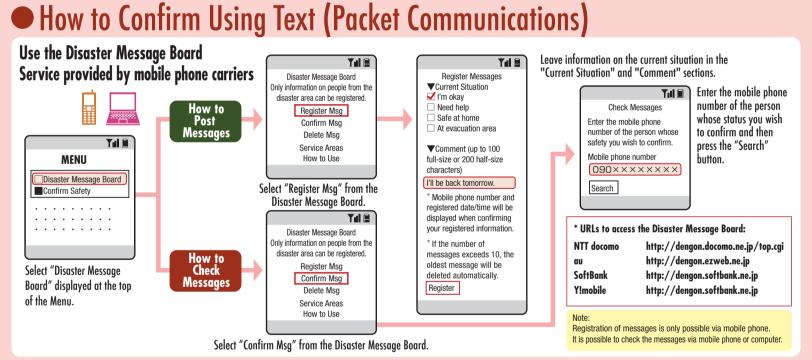
areas where evacuation is not necessary

Area where people do not have to go to a Wide area evacuation shelter because there is little danger from the spread of fire caused by an earthquake.

How to Confirm the Safety of Your Family



Disaster Message Board



Disaster prevention in the home

When disaster strikes, it is important to protect yourself.

Avoiding injury in your home

■ Roughly 30 to 50% of injuries resulting from an earthquake's motion are caused by falling or tipping furniture.

To reduce the chance of injury in your home during an earthquake, take event of an earthquake, toilets may become a fresh look at your living space. For example, see if your furniture is firmly fixed in place and reexamine its installation and arrangement.

Minato City provides fixtures to prevent furniture tipping free of charge to households in the city.

Stay prepared with "self-protection" always in mind so that you can continue living safely in

your own home even after disaster strikes. The ward's emergency supplies mediation program offers a variety of emergency supplies such as fixtures to prevent furniture from overturning, glass shatterproof film, or portable toilets, below their regular prices.





toilet and the like.



Be prepared

Keep a stock of at least 7 days' worth of food

and drinking water per person. Especially in the

unusable due to damaged drainage pipes or

the like. You should also prepare a portable

Gather information using all available means!

Disaster prevention wireless system

This system broadcasts disaster information to Minato residents through outside speakers. If you have difficulty hearing a broadcast, you can call this **Call this number** number to hear it again.

to check broadcasts!

03-5401-0742

Disaster information email service

This service sends disaster information via email to smartphones and mobile phones. You can register to receive it by sending an empty message to the following address or scanning the 2D code.



kumin@bousai.city.minato.tokyo.jp

Disaster prevention app

This disaster prevention app is designed for smartphones and enables you to access disaster-related information provided by Minato City and view hazard maps and disaster preparedness maps. You can download it free of charge by scanning the 2D code with your phone.





 \mathfrak{B}